# **Groundwater Annual Report**

Young Granite Groundwater Source 2020



# Young Granite Groundwater Source

### Introduction

This report is a summary of water accounts, volume pumped and groundwater levels for the Young Granite Groundwater Source. The report is for the period 1 July 2019 to 30 June 2020 based on the water sharing plan that applied over the period. It will be updated on an annual basis.

For detailed information of the hydrogeology, management and past long-term water level behaviour of these water sources refer to the Groundwater Resource Description Report for the Murray-Darling Basin Fractured Rock:

www.industry.nsw.gov.au/\_\_data/assets/pdf\_file/0017/236510/draft-mdb-fractured-rock-wrp-resource-description.pdf

## Description

The Young Granite Groundwater Source is a north-northwest trending elongated batholith centred near the township of Young and which straddles the boundary between eastern parts of the Lachlan and Murrumbidgee River catchments. From Young, this water source has a maximum extent of approximately 25 km northwest to Thuddungra and south almost to Murrumburrah (**Figure 1**).

The Young Granite Groundwater Source (**Figure 1**) comprises fractured, locally weathered, and coarse-grained biotite granodiorite grading to quartz monzonite of Silurian to Devonian age (440-360 million years).

## Water resource management

### Water sharing plan

For the period of reporting, the Young Granite Groundwater Source was managed by the rules defined in the Water Sharing Plan for the NSW Murray Darling Basin Fractured Rock Groundwater Sources 2011. It was replaced on 1 July 2020 by the Water Sharing Plan for the NSW Murray Darling Basin Fractured Rock Groundwater Sources Order 2020.

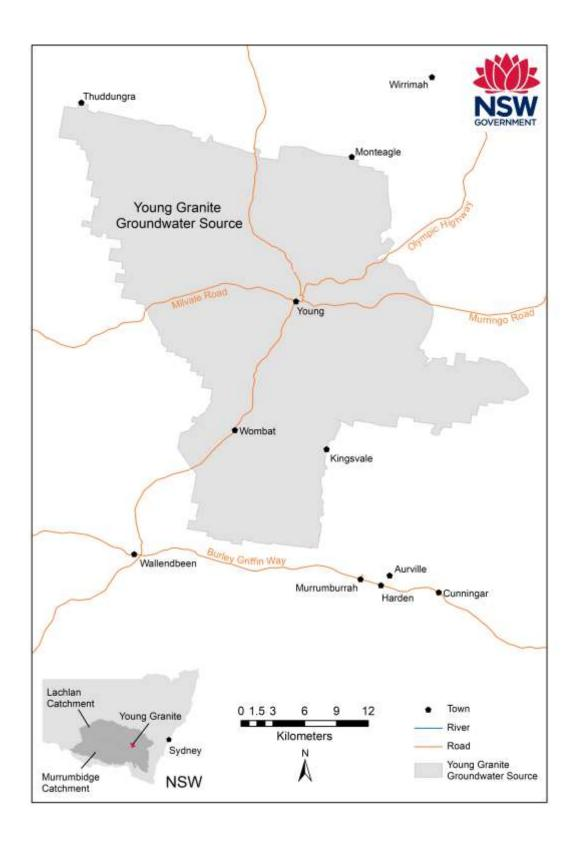
This water sharing plan is available for viewing on the Department of Planning Industry and Environment - Water website at: www.industry.nsw.gov.au/water/plans-programs/water-resource-plans/drafts/nsw-fractured-rock/components

## Basic rights

Basic landholder rights are available in this groundwater source for domestic and stock watering requirements. While landholders don't need an access licence to take water for domestic and stock purposes from groundwater below their property, the bore must be authorised by WaterNSW.

The annual volume of water set aside in the water sharing plan for basic landholder rights is 759 megalitres (ML).

An approval holder is responsible for monitoring water quality from the bore to ensure it is suitable for its intended purpose for the duration of the approval. Inherent water quality and land use activities may make the water in some areas unsuitable for use. Water from the groundwater source should not be used without first being tested and, if necessary, appropriately treated to ensure it is fit for purpose. Such testing and treatment are the responsibility of the water user.



**Figure 1: Location Map** 

#### Groundwater access licences

Groundwater access licence share components for 2019 - 2020 are presented in Table 1

Table 1: Young Granite Groundwater Source share component 30 June 2020

Access Licence Category	Number of Licences	Total Volume
Aquifer <sup>1</sup>	149	6,354

<sup>&</sup>lt;sup>1</sup> Megalitres per unit share

#### **Extraction limit**

All groundwater sharing plans have rules to manage extraction in a water source to the long-term average annual extraction limit.

The extraction limit for this groundwater source was 9,529 ML. It has been revised under the Water Sharing Plan for the NSW Murray Darling Basin Fractured Rock Groundwater Sources 2020 to 7,110 ML/year.

Extraction in the Young Granite Groundwater Source is not compliant if the **5 years** average annual extraction (the assessment period) is more than **105%** of the extraction limit (known as the compliance trigger). If average extraction exceeds the compliance trigger, then the available water determination made for aquifer access licences for the following water year, may be reduced by an amount that would return subsequent total water extraction to the extraction limit.

The compliance with the extraction limit assessment period changed in 2020 (from 3 year to 5 years) with the start of the new water sharing plan.

Compliance against the extraction limit for the Young Granite Groundwater Source is illustrated in **Figure 2**.

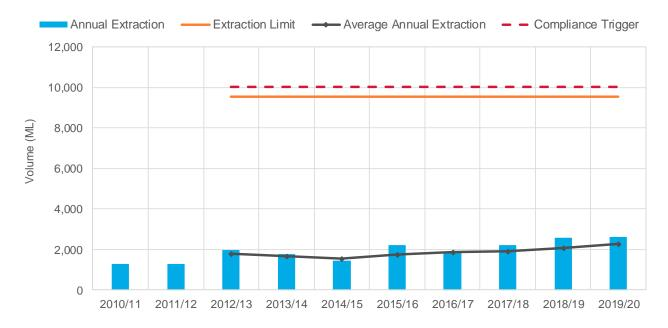


Figure 2: Young Granite groundwater extraction compared to the extraction limit compliance trigger

#### Available water

Total water availability in a water year is controlled by the available water determinations credited to an access licence account, and the carryover rules that dictate the allowable volume to be brought forward from one year to the next.

Total available water for use is controlled by the annual account usage limits, which define the maximum volume of allocated water that can be taken in that water year. The rules and limits that are applicable to the Young Granite Groundwater Source are provided in **Table 2**.

Table 2: Young Granite Groundwater Source access licence account rules

Access Licence Category	Carryover Limit	Annual Use Limit	Maximum AWD		
Aquifer	0.1 ML/share	1.1 ML/share	1 ML/share		

The maximum amount of water that can be debited from an aquifer access licence account in a water year can't exceed 1.1 ML per unit share component (annual use limit) plus any allocation transferred in (temporary trade), and minus any allocation transferred out. This means that metered extraction plus transfers out can't exceed 110 per cent of the of share component, unless water is transferred in.

Total account water is displayed in **Figure 3** showing the proportion available for use and what is not available for use in a year. Total yearly extraction is also displayed. Note, all access licence categories have been combined in **Figure 3**.

There has been no reduction in the available water determination (AWD) for aquifer access licences in the Young Granite Groundwater Source since the water sharing plan first started in 2011.

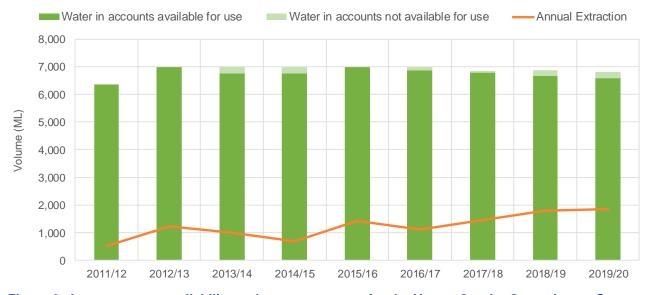


Figure 3: Account water availability and usage summary for the Young Granite Groundwater Source

### **Young Granite Groundwater Source**

### Access licence account summary for the 2019/2020 water year

The following section summarises the water accounting information applicable to the access licences in the Young Granite Groundwater Source for the period 1 July 2019 to 30 June 2020.

The data is presented in **Table 3**. Account summary components have been rounded to the nearest megalitre.

### **Young Granite Groundwater Source**

Table 3: Young Granite Groundwater Source access licence account summary 2019-20, volumes in ML or shares

Access licence category	Share 30 June 2020	Opening balance	AWD			Account usage	End of year balance		End of year forfeit	Carry forward
				In	Out		Available	Unavailable		
Aquifer	6,354	475	6,354	224	224	1,840	4,989	0	4,574	415

### **Explanatory information for Table 3**

Heading		Description		
Share		This is the total share component (entitlement) in the specific licence category and the end of the relevant water year		
Opening balance	The volume of water that has been carried forward from previous years access licence accounts for the relevance category.			
AWD		Increase to total account water as a result of available water determinations (a process which distributes a volume of water to access licence accounts at the commencement of each water year)		
Assignments	Assignments In Increase in account water as a result of allocation assignments (temporary trade) in.			
	Out	Decrease in account water as a result of allocation assignments (temporary trade) out.		
Account usage		Decrease in account water due to account usage		
End of year Available balance		The available (accessible for use) account balance reported and the end of the relevant water year. The total account balance is equal to the available plus unavailable volumes. The volume stated is prior to any end of year forfeits.		
	Unavailable	The amount in accounts that is unavailable for use at the time of reporting due to account usage limits defined in the relevant water sharing plan. The volume is reported at the end of the relevant water year. The total account balance is equal to the available plus unavailable volumes. The volume stated is prior to any end of year forfeits.		
End of Year Forfeit Account water that is forfeited at the er		Account water that is forfeited at the end of the water year as a result of carryover rules defined in the relevant water sharing plan that may restrict the volumes allowed to be carried forward.		
Carry Forward		This represents the account water that is permitted to be carried forward into the next water year as determined by the carryover rules.		
(123)		Denotes a negative value		

## Groundwater trading

Trades are permitted within but not between Young Granite and any other groundwater source.

Allocation assignments (temporary trade)

Trading statistics for the Young Granite Groundwater Source are illustrated in **Figure 4**. The average and maximum value payed per megalitre in 2019-20 was \$350 (single dealing).

Assignment or transfer of rights (permanent trade)

A summary of the assignment or transfer of water access rights dealings in the Young Granite Groundwater Source is provided in **Table 4**.

Other dealings that can result in increased extractions at existing locations or at new locations such as adding or removing approvals from an access licence, or subdivision and consolidation of access licences have not been included in **Table 4**.

Note, permanent dealings and/or new bore applications may not be approved or subject to an annual extraction limit in some parts of this water source. This is due to the high density of bores and/or share volumes in the local area impacting on the groundwater sources and/or the environment.

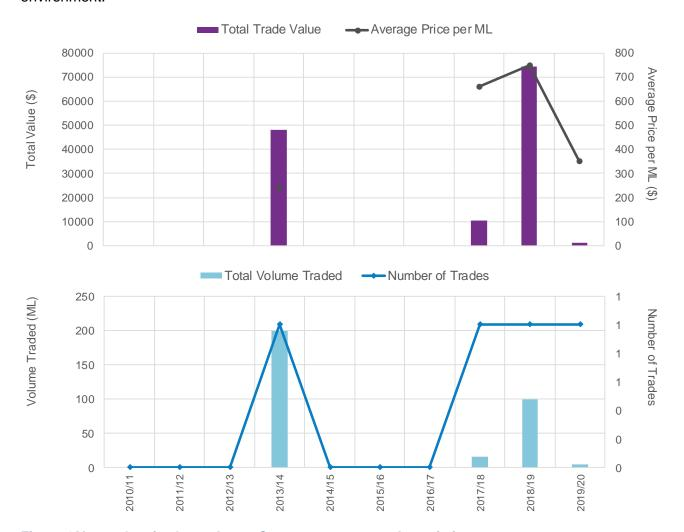


Figure 4 Young Granite Groundwater Source temporary trade statistics

## **Young Granite Groundwater Source**

Table 4: Summary of assignments or transfers of water access rights

Dealing		2010/11	2011/12	2012/13	2013/14	2014/15	2015/16	2016/17	2017/18	2018/19	2019/20
Transfer of WAL	Number	0	0	0	1	1	4	5	2	5	5
(excludes transfers for less than \$1 per share)	Total share transferred	0	0	0	19	68	360	231	59	53	259
Assignment of share	Number	0	0	0	1	2	0	1	3	2	1
component (excludes assignments for less	Total share assigned	0	0	0	200	205	0	100	53	199	220
than \$1 per share)	Average price per ML	0	0	0	240	750	0	750	720	750	1,000

### **Bores**

There are approximately 958 registered bores across the Young Granite Groundwater Source (**Figure 5**). The majority of these bores are used for stock and domestic purposes (Basic Landholder Rights bores). There is also significant reliance on groundwater for irrigation (**Table 5**).

Bores constructed in the deeper parts of the Young Granite Groundwater Source can yield up to 400 ML/year; the majority of production bores supply in the range of 1-30 ML/year (**Figure 6**).

Table 5: Number of licensed water supply bores in the Young Granite Groundwater Source (at June 2020).

Registered Bore Purpose						
Basic Landholder Rights	Local Water Utility					
759	199	0				

# Water level monitoring

WaterNSW monitors groundwater levels at 14 monitoring bores at 9 sites in the Young Granite Groundwater Source (**Figure 7**). At several of the monitoring sites there are two or more pipes monitoring different depths. The depth monitored by each pipe reflects the depth where the casing is slotted to allow groundwater entry into the pipe.

A hydrograph is a plot of groundwater level or pressure from a monitoring bore over time. A representative sample of hydrographs from monitoring bores have been selected and are presented **Figures 8 to 11**.

Data for the monitored bores as well as private bore information can be obtained from the WaterNSW real time data portal (realtimedata.waternsw.com.au/). You can also request information via: Customer.Helpdesk@waternsw.com.au

All 14 bores are monitored manually every four to eight weeks. There are no telemetered monitoring sites.

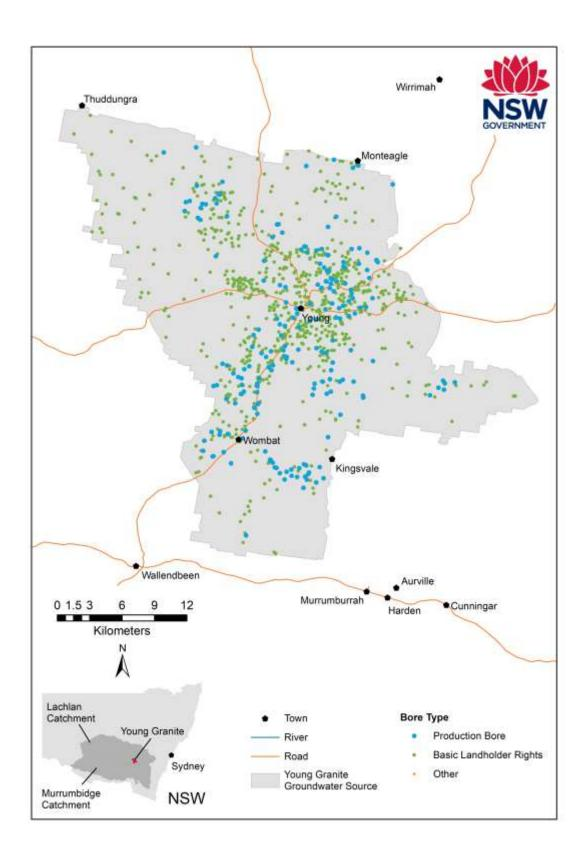


Figure 5: Young Granite Groundwater Source water supply bores by type

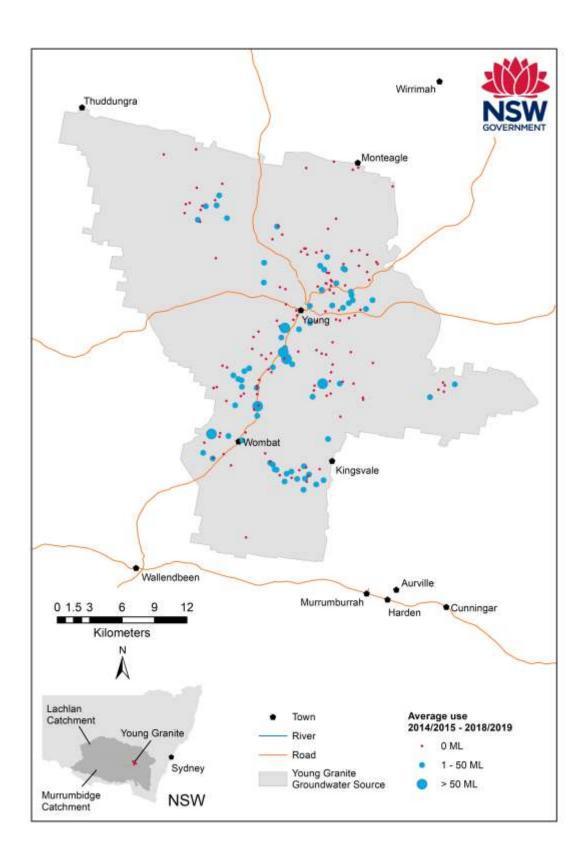


Figure 6: Young Granite Groundwater Source water supply bores and distribution of extraction

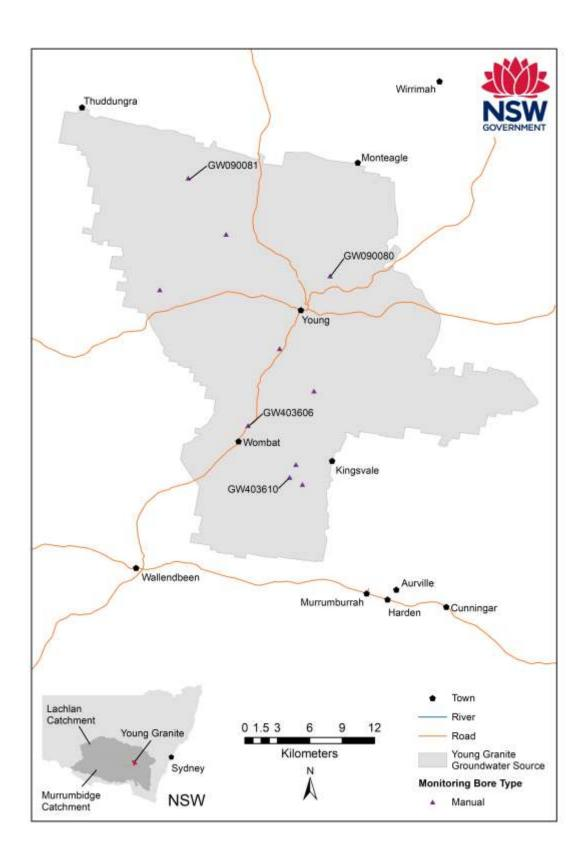


Figure 7: Young Granite Groundwater Source monitoring bore sites

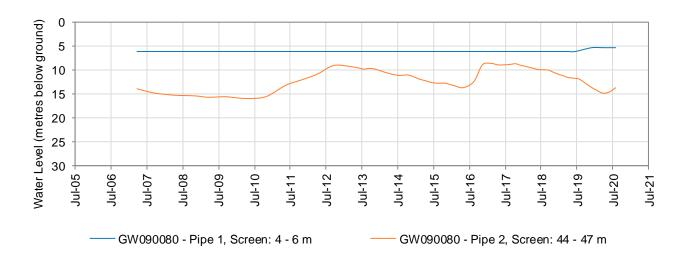


Figure 8: Hydrograph of monitoring bore GW090080

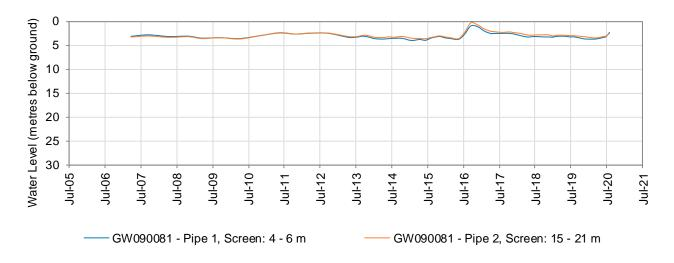


Figure 9: Hydrograph of monitoring bore GW090081

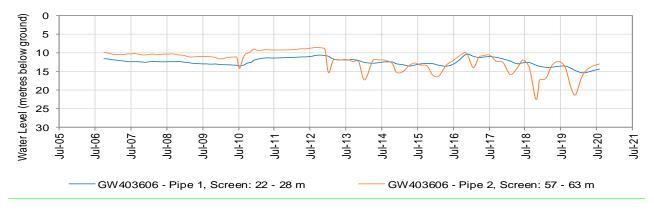


Figure 10: Hydrograph of monitoring bore GW403606

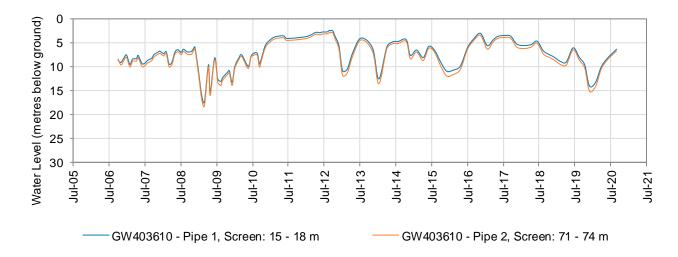


Figure 11: Hydrograph of monitoring bore GW403610

© State of New South Wales through Department of Planning, Industry and Environment 2020. The information contained in this publication is based on knowledge and understanding at the time of writing (December 2020). However, because of advances in knowledge, users are reminded of the need to ensure that the information upon which they rely is up to date and to check the currency of the information with the appropriate officer of the Department of Planning, Industry and Environment or the user's independent

Disclaimer: The information contained in this publication is based on knowledge and understanding at the time of writing (December 2020) and may not be accurate, current or complete. The State of New South Wales (including the NSW Department of Planning, Industry and Environment), the author and the publisher take no responsibility, and will accept no liability, for the accuracy, currency, reliability or correctness of any information included in the document (including material provided by third parties). Readers should make their own inquiries and rely on their own advice when making decisions related to material contained in this publication.